Abandoned Mine Lands Forum

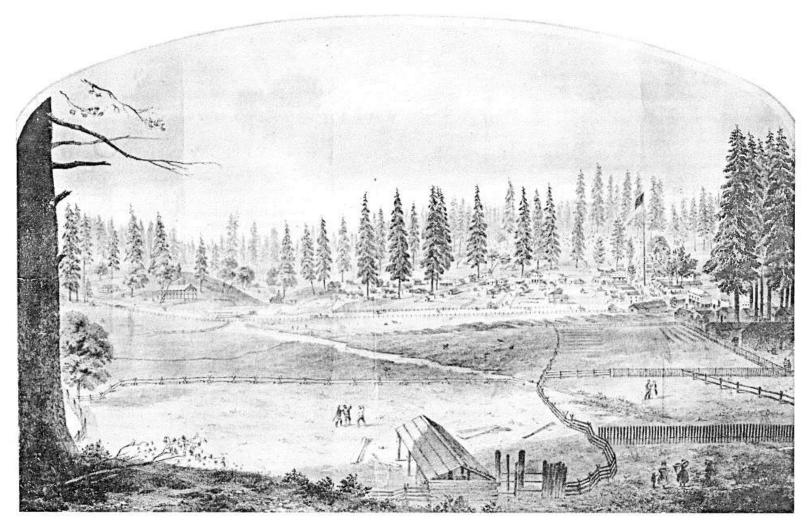
A City Perspective – How to Plan for and Address Past Mining Activities

> City of Grass Valley June 3, 2009

Past Mining Activities in Grass Valley


Heritage of community tied to mining
Contained Empire / Idaho-Maryland Mines
Mines, jobs, economic base shaped City
Mining industry continued to 1956
Community evolved with other industries and / expanded its City limits

Grass Valley- Circa 1852



VIEW OF GRASS VALLEY, 1852

A Few of the Mines in the Area



MINES IN GRASS VALLEY DISTRICT

Portion of the Empire




Photo from The Union collectic

The Pennsylvania Mine was part of the rich Empire Mine complex that kept Grass Valley humming.

Hard Rock Mining



Photo from The Usin collection Veins of gold running far underground provided the reason for the existence of Grass Valley at the turn of the century.

Rose Hill Mine



ROSE HILL MINE, GRASS VALLEY





Examples of Challenges / Issues with Mining Legacy

- Drew Tunnel discharge into City sewer plant from old mine workings (0.50+ mgd)
- Uncover abandoned mine shafts Ivy Street
- Discharge contaminants from surface drainage sources / Memorial Park (Magneta Drain)
- Residual contaminants found in soil conditions of projects – Village at S. Auburn Street, IMMC
- Scenarios presents public health/safety issues?
 - Heavy metals inc. mercury, arsenic, etc.





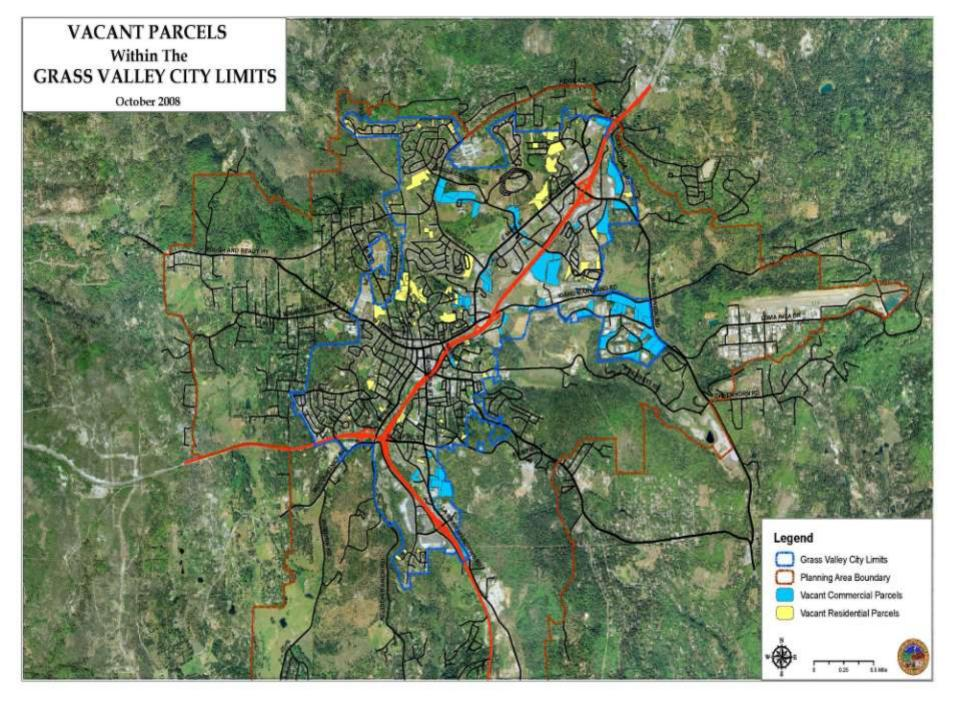




Challenges to Future Planning Programs / Projects

Number of key properties have constraints
 Viable vacant lands are diminishing
 Example: Dorsey Drive interchange

Planning for Future - How do we address past mining & required remediation early in process?
 Applies to Large scale projects / SDA's
 Applies to RDA projects / infill
 Applies to CIP projects

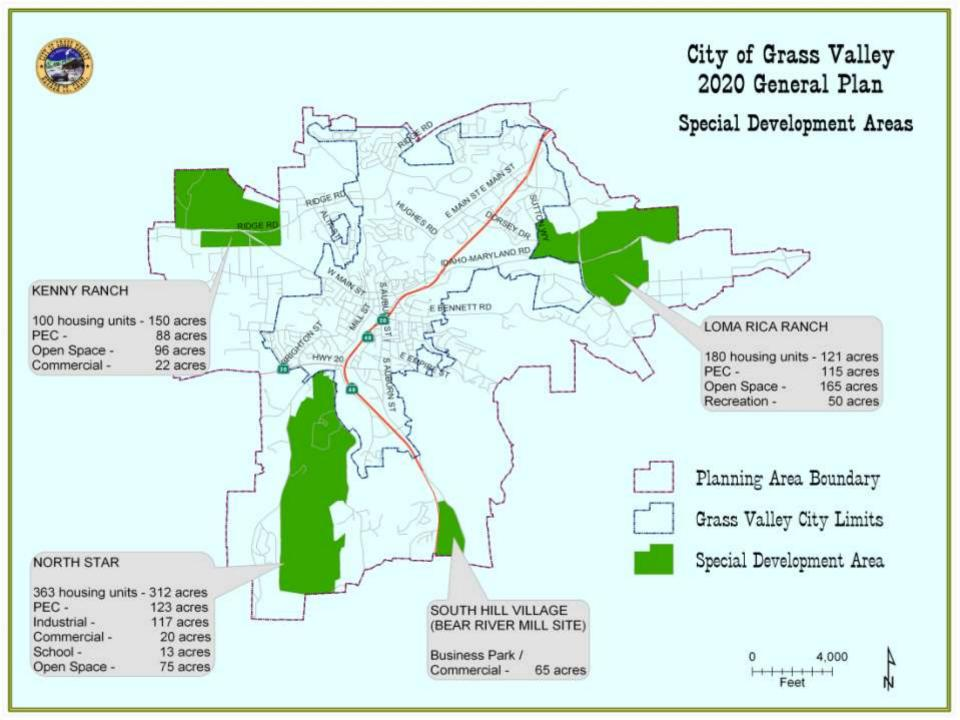


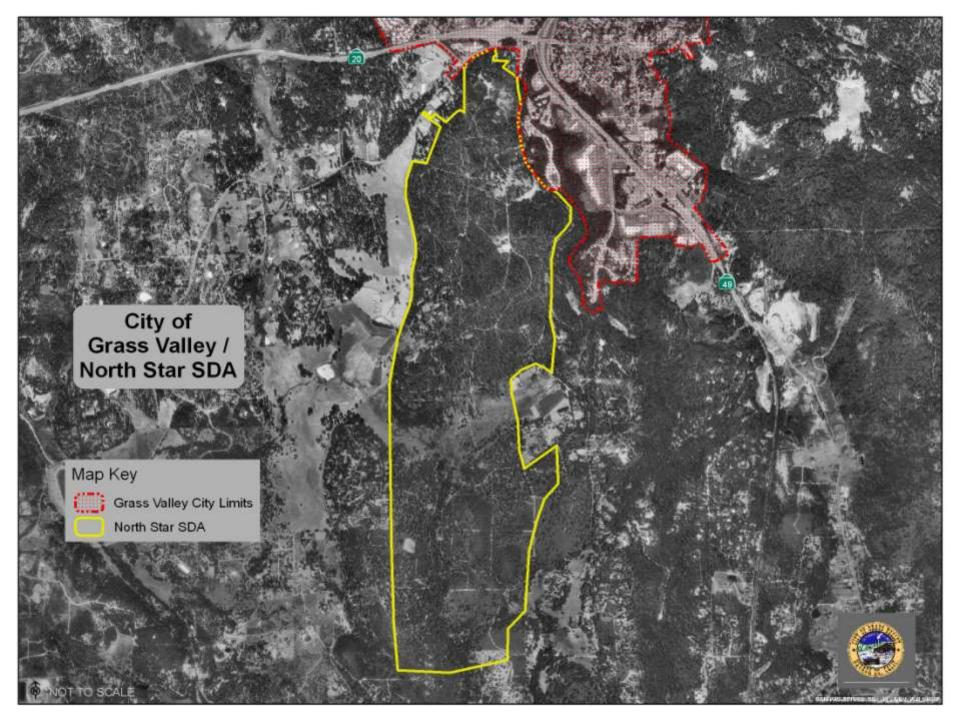
TRANSPORTATION IMPROVEMENTS DORSEY DRIVE INTERCHANGE



TRANSPORTATION IMPROVEMENTS DORSEY DRIVE INTERCHANGE











Planning Area boundary

Grass Valley City Limits

South Hill Village SDA boundary

SOUTHHILL VILLAGE





How to Improve Communication / Remediation Approaches

Here to offer a City perspective / seek input **City has obtained EPA Brownfield Grant** \$200,000 to evaluate mining / milling activities Need clear process on how agencies & private sector when mining issues surfaces..... Who do you call? ID Assessment through remediation steps Limit effects on development, property maintenance, liability

Abandoned Mine Lands Forum

A City Perspective – How to Plan for and Address Past Mining Activities

> City of Grass Valley June 3, 2009

Primary mode of transportation for miners

